

ZONING MAP EXHIBIT Sully District, Fairfax County, Virginia

engineering • surveying • land planning

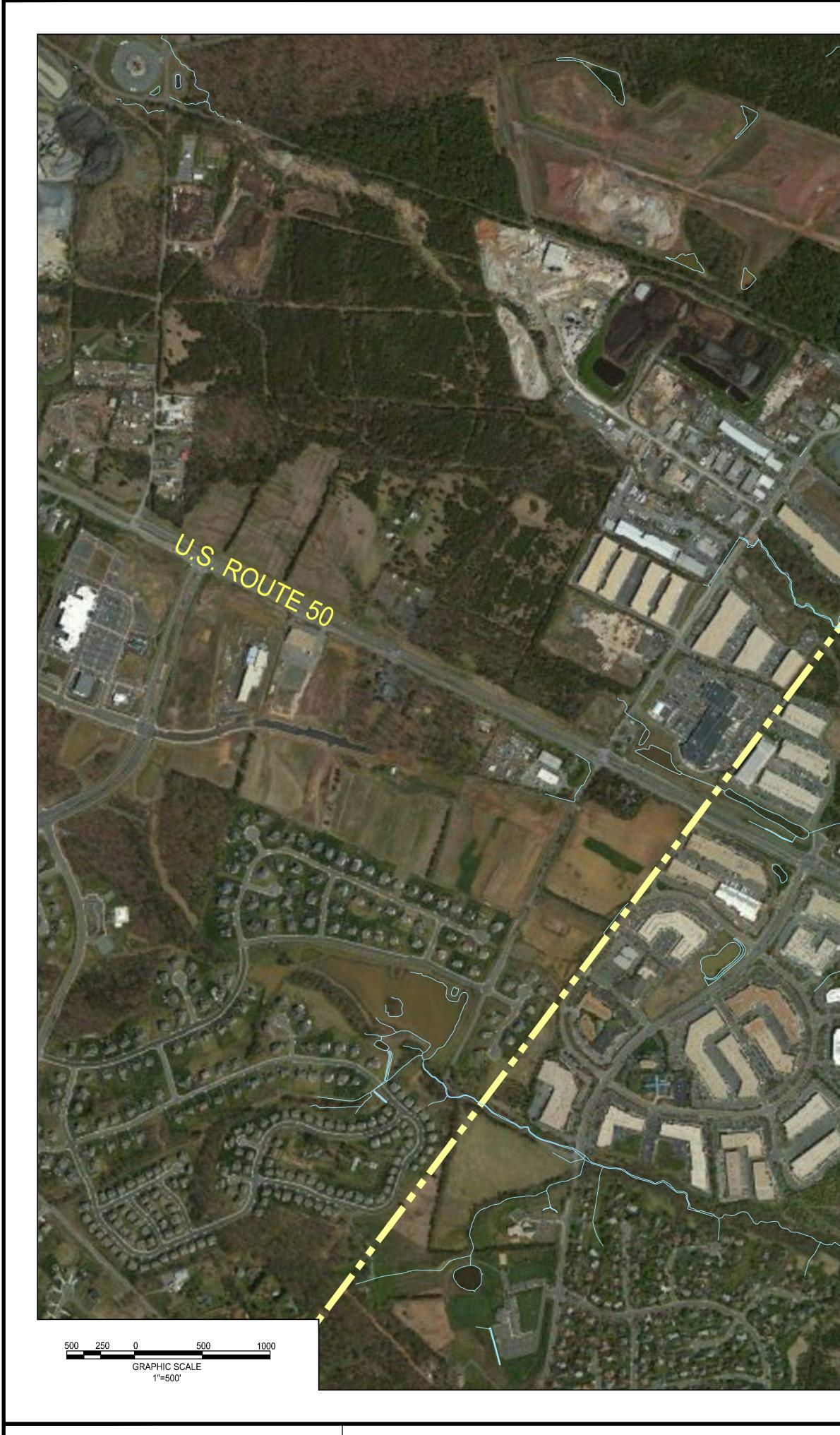


engineering. Boundary and existing base information were obtained from field survey prepared by this firm. 2.

Drawing #:110142

1 OF 4

Scale: 1"= 250'

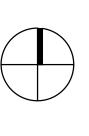




MURDOCK STREET REZONING / RZ 2020-SU-006 AERIAL PHOTO EXHIBIT Sully District, Fairfax County, Virginia

## PROJECT

RU



Aerial Photo Data: Aerial photo obtained through Autodesk Civil 3D 2020.

Source: (c) 2020 Microsoft Corporation (c) 2020 MAXAR (c) CNES (2020) Distribution Airbus DS



Notes/Disclaimer:

- 1. This plan is preliminary in nature and is subject to change based on site surveying and final site engineering.
- Boundary and existing base information were obtained from field survey prepared by this firm.

Date: July 16, 2020 Project #: 19131.003 Drawing #:110142 Scale: 1"= 500'







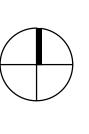
MURDOCK STREET REZONING / RZ 2020-SU-006 AERIAL PHOTO EXHIBIT Sully District, Fairfax County, Virginia

## PROJECT OCATION

U.S


MURDOCK STREET





Aerial Photo Data: Aerial photo obtained through Autodesk Civil 3D 2020.

Source: (c) 2020 Microsoft Corporation (c) 2020 MAXAR (c) CNES (2020) Distribution Airbus DS



Notes/Disclaimer:

- 1. This plan is preliminary in nature and is subject to change based on site surveying and final site
- engineering.2. Boundary and existing base information were obtained from field survey prepared by this firm.

Date: July 16, 2020 Project #: 19131.003 Drawing #:110142 Scale: 1"= 250'



